

IMAGE 36




IMAGE 38 IMAGE 39




IMAGE 37






IMAGE 40 - TAKEN LOOKING UPHILL FROM LOWER PORTION OF PROPERTY. NOTE THAT TREES ARE ALL ROUGHLY SIMILAR IN FORM, DESPITE VARYING TRUNK DIAMETERS, DUE TO COMPETITION FOR LIGHT.

IMAGE 41 - TAKEN LOOKING DOWNHILL FROM UPPER PORTION OF PROPERTY. NOTE THAT CONSTRUCTION OF GRAVEL PARKING PAD SEEN IN IMAGE OCCURED DURING PREVIOUS OWNERSHIP.